International Advanced Research Journal in Science, Engineering and Technology

SITES

Smart And Innovative Technologies In Engineering And Sciences

Gyan Ganga College of Technology Vol. 3, Special Issue 4, November 2016

Morphometric Analysis Based Prioritisation of Belkund Sub-Watershed, Jabalpur District, M.P., India

Nage S.K¹, Deolia D.K¹, Tignath Sanjay², Damle N³

Assistant Professor, Department of Geology, Government Model Science College, Jabalpur, M.P., India¹

Professor, Department of Geology, Government Model Science College, Jabalpur, M.P. India²

Assistant Professor, Department of Civil Engineering, Gyan Ganga College of Technology, Jabalpur, India³

Abstract: Land, water and soil are limited natural resources and their wide utilisation with increasing population is a major area of concern. Belkund sub-watershed is a part of Hiran River Basin. Belkund River is a tributary of Hiran River, which in turn is a tributary of Narmada River of central India. In the present study emphasis is given on the morphometric parameters of sub watershed, Geology using GIS Techniques for prioritizations of micro watersheds.

Keywords: Watershed Prioritisation, GIS, Remote Sensing, Drainage Morphometery.

I. INTRODUCTION

wide utilisation with increasing population is a major area controls, recent diastrophism, geological and geomorphic of concern. Conservation of such type of natural resources history of drainage basin (Strahler, 1964). is important to mitigate the increasing demand of land and water resources. The future of human being is closely So, in the absence of huge hydrological data, associated with proper development and conservation of morphometric parameters along with satellite based landnatural resources like land and water.

Hence sustainable development of natural resources is of prime importance (Panhalkar et al., 2012). The watershed under study receives more than 80% of the rainfall in the monsoon season (June-September).Due to undulating topography much of the naturally incoming water flows out quickly resulting in soil erosion and poor recharge of underground water resources. Keeping above facts in view this study was undertaken to derive different drainage characteristics and thereby to develop geomorphic based prioritisation of sub-watershed.

A watershed is an area from which runoff resulting from precipitation flows past a single point into large streams, lakes or oceans. A watershed is a naturally occurring hydrologic unit characterized by a set of similar topographic, climatic and physical conditions.

Watershed prioritisation is the ranking of different critical In Arc GIS 10.1 software this map was imported and sub-watersheds according to the order in which they have to be taken up for the treatment by soil and water conservation measures. A watershed with higher rate of erosion needs to be given higher priority for soil conservation measures to be adopted.

provides Geomorphological analysis quantitative description of the basin geometry to understand initial

Land, water and soil are limited natural resources and their slopes or inequalities in the rock hardness, structural

use /land-cover information watershed may be helpful in prioritizing the sub-watersheds.

II. STUDY AREA

Belkund sub-watershed is a part of Hiran River Basin. Belkund River is a tributary of Hiran River, which in turn is a tributary of Narmada River of central India. This area lies in the northern part of the Narmada basin which is in the Jabalpur district between 800 10'-800 30' E longitudes and 230 25'-230 40' N latitudes.

III.METHODOLOGY

Topographic sheets (No. 64A/3, 64A/6 and 64A/7) of 1:50000 scale of the area were scanned and imported in ERDAS imagine 8.6 Software. Topographic sheets were georeferenced and mosaiced to have a final map.

digitised. By digitization of sub-watershed boundary, micro-watershed boundaries and stream network, digital maps were generated, which were used for morphometric analysis.

For the prioritisation, 15 micro-watersheds of 4th order were taken. District Resource map of Jabalpur of Geological Survey of India (GSI) was used for geology.



International Advanced Research Journal in Science, Engineering and Technology

IARJSET

SITES

Smart And Innovative Technologies In Engineering And Sciences

Gyan Ganga College of Technology

IV.RESULTS AND INTERPRETATIONS

1. Qualitative and Descriptive Analysis of the Study Area

Belkund sub-watershed represents a very complex history of development. This river initially runs towards east, then it takes a turn following north-south lineament. Further ahead it moves in the southerly direction till it comes in the contact of the Gondwana rocks and metamorphics, where again it moves south-westward, then gradually turning to west-north-west to finally settle along the westerly direction. The whole course is like a hook. The Belkund River rising from the metamorphic terrain, shows youthful stage. This is a puzzling point in the sense whether this area was the metamorphic platform originally higher in this area or it faced neo-tectonic rejuvenation? In any case intense differential weathering governed by structures and lineaments are quite obvious. In the southern part of this sub-watershed two alluvial fan-like depositions are present. (Figure- 1 & Figure- 2)

2. Quantitative Analysis of the study Area

For the sake of statistical analysis in this work most important parameters have been taken in consideration and are given in the table below.

Table-1: Formulae for computation of morphometric parameters

Please Refer Annexure-I

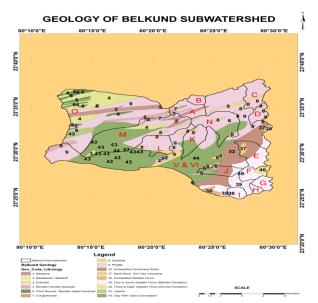


Figure-1. Geological Map of the Area

Values of different morphometric parameters obtained are shown in Table-2. Statistical analysis was done through Pearson correlation matrix. The form parameters have complexly controlled the organisation but these are not correlated with number of 1st and 2nd order streams and length of 1st order streams.

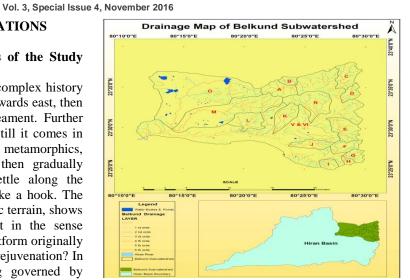


Figure-2. Drainage network of Belkund Sub-watershed

Table-2.Values of morphometric parameters of Belkund Sub-watershed Please Refer Annexure -II

Therefore, the sub-watershed becomes very deceptive. At initiation stage, the runoff processes dominate and the stream organisation suddenly appears to execute the erosional functions on the basin but here the hydrodynamics is taking use of the opportunity of available structural features, lithological directions and original form of the terrain. But as soon as the organisation up to second order level completed, it comes down to obstructive nature of the lithology and structures, which then take an upper age in controlling the drainage basin development, that becomes form and ratio dependent. The stream frequency in most of the cases falls around the value of coefficient around 0.50, but the drainage density shows very strong correlations with the form factors and relief parameters. This typical sensitivity is ratio dependent, which is itself a complex operative state of drainage system. The erosive nature in upper reaches is not duly balanced in the lower reaches and at higher order it indicates shift of energy state showing sudden depositional phase towards the lower end.

Prioritisation of Sub-watershed

For the prioritisation of micro-watersheds, on the basis of morphometric parameters, ranking of micro-watersheds were determined. After the ranking of each parameter, compound values were obtained by adding the ranking values for all the parameters of each micro-watershed. Based on average value of these parameters, final priorities were given to all micro-watersheds of a subwatershed.

The highest values of morphometric parameters i.e. stream frequency, drainage density, texture ratio, relief ratio, drainage texture and length of overland flow of microwatersheds were given rating 1, the next highest values

International Advanced Research Journal in Science, Engineering and Technology

SITES

Smart And Innovative Technologies In Engineering And Sciences



Vol. 3, Special Issue 4, November 2016

were given a rating of 2, and so on as these morphometric The micro-watersheds were classified into four scales of parameters generally show positive correlation with soil priority i.e. very high priority, high priority, medium erosion (Biswas et al., 2002; Nooka Ratnam et al., 2005; priority and low priority. Final priority map is presented in Thakkar and Dhiman, 2007; Sharma, 2010). The lowest Fig.-3. As per table-4, micro-watersheds F, E, J and C are values were rated last in the series number.

For the basin shape parameters i.e. form factor, circulatory ratio, elongation ratio and compactness coefficient the are under medium priority and micro-watersheds L, H and lowest values were given a rating of 1, the next lowest B are under low priority. values were given a rating of 2, and so on as the basin shape parameters generally show negative correlation with soil erosion (Biswas et al., 2002; Nooka Ratnam et al., 2005; Thakkar and Dhiman, 2007; Sharma, 2010).

The values of compound parameters were taken for priority classification. Minimum value of compound parameter was given the top priority whereas maximum value of compound parameter was given the last priority. The micro-watersheds were classified into four scales of priority i.e. very high priority, high priority, medium priority and low priority.

Table-3 presents the ranking of micro-watersheds of [5] Belkund sub-watershed on the basis of morphometric parameters which were computed earlier and were presented in Table-2.

Table-3. Ranking of micro-watersheds of Belkund Subwatershed.

Table-4.Final priority of Belkund Sub-watershed Please refer Annexure-IV

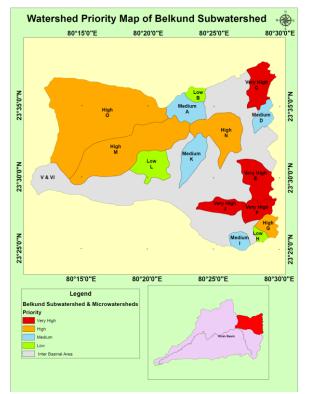


Figure-3 Prioritisation of micro-watersheds of Belkund Sub-watershed.

under very high priority, micro-watersheds G, M, O and N are under high priority, micro-watersheds A, D, K and I

REFERENCES

- [1] Biswas, S., Sudhakar, S. and Desai, V.R. (2002). "Remote sensing and geographic information system based Approach for watershed conservation". J. Surveying Engineering, 108-124.
- [2] J Chorley, R. J., Malm, D.E.G. and Pogorzelski, H.A. (1957). "A new standards for estimating basin shape", Amer. Journ. Sci., Vol.255, pp. 138-141.
- Chorley, R. J. (1962). "Geomorphology and SystemsTheory". U.S. Geol. Surv. Prof. Pap., No. 500-B. "Geomorphology and General [3]
- [4] Chorley, R. J., et al. (1969). "Water, Earth and Man", Methuen, London, 588 pp.
- Cooke, R.U. and Doornkamp, J.C. (1974). "Geomorphology in Environmental management". Clarendon Press, Oxford, 412 pp.
- [6] Doornkamp, J.C. and C.A.M. King, (1971). "Numerical Analysis in Geomorphology", Arnold, London, 372p.
- Faniran, A. (1968). "The Index of Drainage Intensity A [7] Provisional New Drainage Factor", Australian Journal of Science, 31, pp 328-330.
- [8] Horton, R.E. (1932). "Drainage basin characteristics", Trans. Amer. Geophys. U. Vol. 14, pp. 350-361.
- [9] Horton, R.E. (1945). "Erosional development of streams and their drainage basin. Hydrological approach to quantitative morphology". Geol. Soc. Am. Bull. 56: pp. 275-370.
- [10] Javed, A., Khanday, M.V. and Ahmed, R. (2009). "Prioritization of sub-watershed based on morphometric and land use analysis using remote sensing and GIS techniques". Indian Soc. Remote Sens., 37: 261-274.
- [11] Langbein, W.B. (1947). "Topographic characteristic of drainage basins". USGS, WSP 968-C: 127-157.
- [12] Maxwell, J.C. (1960). "Quantitative geomorphology of the San Dimas Experimental Forest, California", Office of Naval Research, Geography Branch, Project NR 389-042. Technical Report, 19.
- Melton, M.A. (1957). "An analysis of the relations among elements [13] of climate, surface properties and geomorphology". Project NR 389042, Tech Rep. 11, Columbia University.
- [14] Melton, M.A. (1958 a). "Geometric properties of mature drainage systems and their representation in an E4 phase space", Journal of Geology, Vol. 66 pp. 35-56.
- [15] Melton, M.A. (1958 b). "Correlation structure of morphometric properties of drainage systems and their controlling agents", Journal of Geology, Vol. 66 pp. 442-60. [16] Miller, V.C. (1953). "A quantitative geomorphic study of drainage
- basin characteristics in the Clinch mountain area, Virginia and Tennesses". Deptt. Of Geology, Technical Report 3, Project NR 389-042. Columbia University, New York.
- [17] Morisawa, M.E. (1959). "Relation of Quantitative Geomorphology to Stream Flow in Representative Watersheds of the Applachian Plateau Province", Technical Report 20, Dept. of Geol., Columbia University, New York, 94 pp.
- [18] Nooka, Ratnam, K., Shrivastava, Y.S., Venkateshwara Rao, V., Amminedu, E. and Murthy, K.S.R. (2005). "Check Dam Positioning by Prioritization of micro watershed using SYI model and Morphometric Analysis - Remote sensing and GIS perspective". J. Indian Soc. Remote Sens. 33(1): 25-38.
- [19] Panhalkar, S.S., Mali, S.P. and Pawar, C.T. (2012). "Morphometric analysis and watershed development prioritization of Hiranyakeshi Basin in Maharashtra, India". International Journal of Environmental Sciences, Vol.3, No.1, 525-534.



International Advanced Research Journal in Science, Engineering and Technology



Smart And Innovative Technologies In Engineering And Sciences



Gyan Ganga College of Technology Vol. 3, Special Issue 4, November 2016

- [20] Schumm, S.A. (1956). "Evaluation of drainage system and slopes in badlands at Perth Amboy, New Jersey". Geol. Soc. Am. Bull. 67: geomorphology". Trans. Am. Geophys. Union, 38 : 913-920. 567-646.
- [21] Schumm, S.A. (1972). "Fluvial Palaeochannels in Recognition of Ancient Sedimentary Environments". Edited by J.K. Rigby and W.K. Hamblin, Soc. Econ. Palaeont. Mineral, Special Publication 16, pp. 98-107.
- [22] Schumm, S.A. (1974). "Geomorphic thresholds and complex response of drainage systems". In: Fluvial Geomorphology; Proc. 4th Ann. Symp. Geom. Sunj. -Binghampton, N.Y.: 299-310.
- [23] Sharma, S.K. (2010). "Geomorphological based identification of critical watershed for soil conservation using GIS and Remote sensing". Unpublished Ph.D. Thesis, JNKVV, Jabalpur, (M.P.)
- [24] Singh, S.R. (1985). "Quantitative analysis of the Hiran catchment of land resource development and management: A case study based on aerial photo interpretation". The National Geographical Journal of India, 31(1): 10-17.

- [26] Strahler, A.N. (1964)."Quantitative geomorphology of drainage basins and channel networks", Handbook of Applied Hydrology: Ed. By Ven Te Chow, McGraw Hill Book Company, New York, 55-67.
- [27] Thakkar, A. and Dhiman, S.D. (2007). "Morphometric analysis and prioritization of mini watersheds in Mohr watershed, Gujarat using remote sensing and GIS techniques". J. Indian Soc. Remote Sens., 35(4): 313-322.
- Verstappen, H. Th. (1983). "Applied Geomorphology [28] Geomorphology surveys for environmental development". Elsevier Science Publishers B.V. Amsterdam, The Netherland. 66 -71.

ANNEXURE -- I

Morphometric Parameter	Formula	Reference
Stream Order	Hierarchical rank	Strahler (1964)
Stream length(Lu)	Length of the stream	Horton (1945)
Watershed Perimeter(Pr)	Length of the watershed boundary	
Maximum Length of Watershed	Distance between watershed outlet and the farthest point in	
(Lb)	the watershed	
Mean stream	Lm = Lu / Nu	
length	where Lu=Total stream length of order 'u'	Strahler (1964)
(Lm)	Nu=Total number of stream segments of order 'u'	
Stream length	SLR = Lu / Lu - 1	
ratio	where $Lu = mean$ stream length of order 'u'	Horton (1945)
(SLR)	L u-1 = mean stream length of its next lower order	
Bifurcation	Rb = Nu / Nu + 1	
ratio	where Nu = Total no. of stream segments of order 'u'	Schumm (1956)
(Rb)	N $u + 1 =$ Number of segments of the next higher order	
D. I	Dd =TLu /A	
Drainage	where $Dd = drainage density$	II (1045)
density	TLu = Total stream length of all orders	Horton (1945)
(Dd)	A = area of the basin (km ²)	
C.	Fs =TNu/A	
Stream	where $F_s =$ stream frequency	TT (10.17)
frequency	TNu = total number of streams of all orders	Horton (1945)
(Fs)	A = area of the basin(km 2)	
	$CR = 4 * \pi * A/P_r^2$	
Circulatory	where $CR = circulatory ratio$	
ratio	$\pi = \pi$ value i.e., 3.141	Miller (1953)
(CR)	A = area of the basin, km^2	
	Pr^{2} = square of the perimeter, km	
	$ER = 2/Lb.\sqrt{\frac{A}{2}}$	
Elongation ratio	where ER = elongation ratio	M ⁽¹¹) (1052)
(ER)	A = area of the basin, km2	Miller (1953)
	$\pi = \pi$ value i.e., 3.141 Lb = basin length, km	
	$r = \pi / \text{Lb}^2$	
Form factor	where, $Ff = form factor$	
(Ff)	A = area of the basin, km2	Schumm (1956)
	Lb = basin length	
Drainage	DrTx = TNu/P	
0	where $TNu = total no. of streams of all orders$	Horton (1045)
(DrTr)		Horton (1945)
(DrTx)	Pr = basin perimeter, km	

International Advanced Research Journal in Science, Engineering and Technology



SITES

Smart And Innovative Technologies In Engineering And Sciences

Gyan Ganga College of Technology Vol. 3, Special Issue 4, November 2016



	vol. 5, opecial issue 4, November 2010	
Compactness Coefficient(CC)	CC= 0.2821 .Pr/A ^{0.5} Where A=Area of the basin(km ²)	Horton (1945)
	Pr=Perimeter of the basin(km)	
Texture Ratio(TxR)	$TxR = N_1/Pr$ where, N_1 =Total number of first	Horton (1945)
	order streams; Pr=Perimeter of watershed	
Length of overland	Lo= 1/2Dd where,	Horton (1945)
flow (Lo)	Dd=Drainage density	
Constant of channel	Cm=1/Dd where,	Schumm(1956)
maintenance (Cm)	Dd=Drainage density	Sentimin(1)50)
Rho Coefficient (p)	Rho Coefficient (ρ)= Stream Length Ratio(SLR)/	Horton (1945)
Taio eoemeient (p)	Bifurcation Ratio (Rb)	
Infiltration Number	Dd. Fs where, $Dd = drainage density$	Faniran, (1968)
(IN)	Fs = stream frequency	1 annan, (1900)
Lemniscate's Ratio (Lmt R) (k)	$k = Lb^2/4$.A. Where, Lb is the basin length (Km) and A is	Chorley
	the area of the basin (km ²).	et.al.(1957)
Maximum Watershed Relief(H)	Maximum vertical distance between the lowest and highest	
	points of a watershed	
Relief Ratio	Total relief of watershed divided by the maximum length of	Schumm(1956)
	the watershed.	Senamin(1950)
Ruggedness Number (RN)	RN = H.Dd where H= Maximum Watershed Relief	Strahler (1968)
	Dd=Drainage density	Summer (1900)
Relative Relief(Rr)	Rr=H/Pr where H=maximum watershed relief	Melton (1957)
	Pr=perimeter of the watershed	(1)0()

Annexure –II

S. No	Name of Mico- Watershed	Area (A)	Perimeter (Pr)	Basin Length (Lb)	No. Of 1st order streams (N1)	Length of Ist order streams (L1)	No. Of 2nd order streams (N2)	Length of 2nd order streams (L2)
1	2	3	4	5	6	7	8	9
2	А	13.16	16.24	5.27	39	21.7	9	8.67
3	В	4.10	8.28	2.58	23	9.73	5	1.99
4	С	14.70	19.65	6.49	65	32.43	13	11.47
5	D	6.70	12.50	4.88	25	15.15	5	3.94
6	Е	16.47	19.15	6.68	78	31.17	19	13.64
7	F	9.21	13.85	5.15	59	20.6	15	5.13
8	G	5.88	10.79	3.27	33	11.68	10	5.85
9	Н	2.98	6.68	2.44	14	3.99	4	2.00
10	Ι	5.08	8.36	2.91	25	10.08	6	4.76
11	J	9.26	14.82	6.49	44	12.99	16	7.03
12	K	13.50	17.28	7.55	26	17.17	4	10.03
13	L	14.85	17.77	5.01	49	29.93	10	9.52
14	М	56.86	40.46	17.09	84	50.02	22	23.34
15	Ν	24.64	25.43	7.44	76	42.09	18	12.48
16	0	106.62	50.34	16.44	151	90.54	37	27.42

S.No	Name of Mico- Watershed	No. Of 3rd order streams (N3)	Length of 3rd order streams (L3)	No. Of 4th order streams (N4)	Length of 4th order streams (L4)	Total No of Streams (TNu)	Total Length of Streams (TLu)
1	2	10	11	12	13	14	15
2	А	2	2.55	1	4.68	51	37.6
3	В	2	4.49	1	0.37	31	16.58
4	С	4	5.57	1	5.65	83	55.12

ISSN (Online) 2393-8021 ISSN (Print) 2394-1588

IARJSET

International Advanced Research Journal in Science, Engineering and Technology



SITES

Smart And Innovative Technologies In Engineering And Sciences



Gyan Ganga College of Technology Vol. 3. Special Issue 4. November 2016

	Vol. 3, Special Issue 4, November 2016											
5	D	2	5.05	1	0.66	33	24.8					
6	Е	4	4.50	1	7.72	102	57.03					
7	F	3	7.53	1	0.91	78	34.17					
8	G	3	3.02	1	1.15	47	21.7					
9	Н	2	0.97	1	0.70	21	7.66					
10	Ι	3	2.79	1	0.54	35	18.17					
11	J	2	3.23	1	6.08	63	29.33					
12	K	2	6.75	1	1.91	33	35.86					
13	L	3	2.91	1	2.71	63	45.07					
14	М	7	7.00	1	20.23	114	100.59					
15	Ν	3	12.81	1	6.07	98	73.45					
16	0	6	17.21	1	3.12	195	138.29					

S. No	Name of Mico- Watershed	Drainage Texture (DrTx)	Texture Ratio (TxR)	Stream Frequency (Fs)	Drainage Density (Dd)	Stream Length Ratio Between 1st & 2nd Order (SLR 1st&2nd)	Stream Length Ratio Between 2nd & 3rd Order (SLR 2nd&3rd)
1	2	16	17	18	19	20	21
2	А	3.14	2.40	3.88	2.86	1.73	1.32
3	В	3.74	2.78	7.56	4.04	0.94	5.64
4	С	4.22	3.31	5.65	3.75	1.77	1.58
5	D	2.64	2.00	4.93	3.70	1.30	3.20
6	E	5.33	4.07	6.19	3.46	1.80	1.57
7	F	5.63	4.26	8.47	3.71	0.98	7.34
8	G	4.36	3.06	7.99	3.69	1.65	1.72
9	Н	3.14	2.10	7.05	2.57	1.75	0.97
10	Ι	4.19	2.99	6.89	3.58	1.97	1.17
11	J	4.25	2.97	6.80	3.17	1.49	3.68
12	K	1.91	1.50	2.44	2.66	3.80	1.35
13	L	3.55	2.76	4.24	3.04	1.56	1.02
14	М	2.82	2.08	2.00	1.77	1.78	0.94
15	Ν	3.85	2.99	3.98	2.98	1.25	6.16
16	0	3.87	3.00	1.83	1.30	1.24	3.87

S. No	Name of Mico- Watershed	Bifurcation Ratio Between 1st order & 2nd Order (Rb 1st&2nd)	Bifurcation Ratio Between 2nd order & 3rd Order (Rb 2nd&3rd)	Form Facto r (Ff)	Circul atory Ratio (CR)	Elongati on Ratio (ER)	Compactn ess Coefficient (CC)	Constant Channel Maintena nce (Cm)
1	2	22	23	24	25	26	27	28
2	А	4.33	4.50	0.47	0.63	0.78	1.26	0.35
3	В	4.60	2.50	0.62	0.75	0.89	1.15	0.25
4	C	5.00	3.25	0.35	0.48	0.67	1.45	0.27
5	D	5.00	2.50	0.28	0.54	0.60	1.36	0.27
6	E	4.11	4.75	0.37	0.56	0.69	1.33	0.29
7	F	3.93	5.00	0.35	0.60	0.67	1.29	0.27
8	G	3.30	3.33	0.55	0.63	0.84	1.25	0.27
9	Н	3.50	2.00	0.50	0.84	0.80	1.09	0.39
10	Ι	4.17	2.00	0.60	0.91	0.87	1.05	0.28
11	J	2.75	8.00	0.22	0.53	0.53	1.37	0.32
12	K	6.50	2.00	0.24	0.57	0.55	1.33	0.38
13	L	4.90	3.33	0.59	0.59	0.87	1.30	0.33
14	М	3.82	3.14	0.19	0.44	0.50	1.51	0.57
15	Ν	4.22	6.00	0.45	0.48	0.75	1.45	0.34
16	0	4.08	6.17	0.39	0.53	0.71	1.38	0.77

ISSN (Online) 2393-8021 ISSN (Print) 2394-1588

IARJSET

International Advanced Research Journal in Science, Engineering and Technology



SITES

Smart And Innovative Technologies In Engineering And Sciences





Vol. 3, Special Issue 4, November 2016

S. No	Name of Mico- Watershed	Length of Over Land Flow (Lo)	Lemniscate Ratio (Lmt R)	Infiltration Number (IN)	Rho Coefficient (ρ) Between 1st & 2nd Order (ρ 1st&2nd)	Rho Coefficient (ρ) Between 2nd Order & 3rd Order(ρ 2nd&3rd)
1	2	29	30	31	32	33
2	А	0.18	1.32	11.07	1.31	0.96
3	В	0.12	0.65	30.58	0.17	1.84
4	С	0.13	1.62	21.17	1.12	1.54
5	D	0.14	1.22	18.23	0.41	2.00
6	E	0.14	1.67	21.44	1.15	0.86
7	F	0.13	1.29	31.42	0.13	0.79
8	G	0.14	0.82	29.50	0.96	0.99
9	Н	0.19	0.61	18.11	1.81	1.75
10	Ι	0.14	0.73	24.64	1.68	2.08
11	J	0.16	1.62	21.55	0.40	0.34
12	K	0.19	1.89	6.49	2.82	3.25
13	L	0.16	1.25	12.88	1.53	1.47
14	М	0.28	4.27	3.55	1.89	1.21
15	Ν	0.17	1.86	11.86	0.20	0.70
16	0	0.39	4.11	2.37	0.32	0.66

S. No	Name of Mico-Watershed	Basin Relief	Relief Ratio	Ruggedness Number (RN)
1	2	34	35	36
2	А	0.06	0.011	0.03
3	В	0.1	0.039	0.16
4	С	0.14	0.022	0.08
5	D	0.04	0.008	0.03
6	E	0.22	0.033	0.11
7	F	0.14	0.027	0.10
8	G	0.12	0.037	0.14
9	Н	0.08	0.033	0.08
10	Ι	0.12	0.041	0.15
11	J	0.16	0.025	0.08
12	K	0.1	0.013	0.04
13	L	0.14	0.028	0.08
14	М	0.18	0.011	0.02
15	N	0.1	0.013	0.04
16	0	0.18	0.011	0.01

Annexure-III

S. No	Micro- watershed	Drainage Texture	Rank	Texture Ratio	Rank	Stream Frequency	Rank
1	А	3.14	12	2.40	11	3.88	12
2	В	3.74	9	2.78	9	7.56	3
3	С	4.22	5	3.31	3	5.65	8
4	D	2.64	14	2.00	14	4.93	9
5	Е	5.33	2	4.07	2	6.19	7
6	F	5.63	1	4.26	1	8.47	1
7	G	4.36	3	3.06	4	7.99	2
8	Н	3.14	11	2.10	12	7.05	4
9	Ι	4.19	6	2.99	6	6.89	5
10	J	4.25	4	2.97	8	6.80	6
11	K	1.91	15	1.50	15	2.44	13
12	L	3.55	10	2.76	10	4.24	10

ISSN (Online) 2393-8021 ISSN (Print) 2394-1588

IARJSET

International Advanced Research Journal in Science, Engineering and Technology



SITES

Smart And Innovative Technologies In Engineering And Sciences





Vol. 3, Special Issue 4, November 2016

13	М	2.82	13	2.08	13	2.00	14			
14	Ν	3.85	8	2.99	7	3.98	11			
15	0	3.87	7	3.00	5	1.83	15			

S. No	Drainage Density	Rank	Length of Over Land Flow	Rank	Relief Ratio	Rank
1	2.86	11	0.18	5	0.011	12
2	4.04	1	0.12	15	0.039	2
3	3.75	2	0.13	14	0.022	9
4	3.70	4	0.14	12	0.008	15
5	3.46	7	0.14	9	0.033	4
6	3.71	3	0.13	13	0.027	7
7	3.69	5	0.14	11	0.037	3
8	2.57	13	0.19	3	0.033	5
9	3.58	6	0.14	10	0.041	1
10	3.17	8	0.16	8	0.025	8
11	2.66	12	0.19	4	0.013	11
12	3.04	9	0.16	7	0.028	6
13	1.77	14	0.28	2	0.011	14
14	2.98	10	0.17	6	0.013	10
15	1.30	15	0.39	1	0.011	13

S. No	Compactness Coefficient	Rank	Form Factor	Rank	Circulatory Ratio	Rank	Elongation Ratio	Rank
1	1.26	5	0.47	10	0.63	11	0.78	10
2	1.15	3	0.62	15	0.75	13	0.89	15
3	1.45	14	0.35	6	0.48	2	0.67	6
4	1.36	10	0.28	4	0.54	6	0.60	4
5	1.33	9	0.37	7	0.56	7	0.69	7
6	1.29	6	0.35	5	0.60	10	0.67	5
7	1.25	4	0.55	12	0.63	12	0.84	12
8	1.09	2	0.50	11	0.84	14	0.80	11
9	1.05	1	0.60	14	0.91	15	0.87	14
10	1.37	11	0.22	2	0.53	5	0.53	2
11	1.33	8	0.24	3	0.57	8	0.55	3
12	1.30	7	0.59	13	0.59	9	0.87	13
13	1.51	15	0.19	1	0.44	1	0.50	1
14	1.45	13	0.45	9	0.48	3	0.75	9
15	1.38	12	0.39	8	0.53	4	0.71	8

Annexure-IV

S. No	Micro- watershed	Drainage Texture	Texture Ratio	Stream Frequency	Drainage Density	Length of Over Land Flow	Compactness Coefficient
1	А	12	11	12	11	5	5
2	В	9	9	3	1	15	3
3	C	5	3	8	2	14	14
4	D	14	14	9	4	12	10
5	E	2	2	7	7	9	9
6	F	1	1	1	3	13	6
7	G	3	4	2	5	11	4
8	Н	11	12	4	13	3	2
9	Ι	6	6	5	6	10	1
10	J	4	8	6	8	8	11
11	K	15	15	13	12	4	8

International Advanced Research Journal in Science, Engineering and Technology



SITES

Smart And Innovative Technologies In Engineering And Sciences

Gyan Ganga College of Technology



Vol. 3, Special Issue 4, November 2016

	Vol. 3, opecial issue 4, November 2010									
12	L	10	10	10	9	7	7			
13	М	13	13	14	14	2	15			
14	N	8	7	11	10	6	13			
15	0	7	5	15	15	1	12			

S. No	Relief Ratio	Form Factor	Circulatory Ratio	Elongation Ratio	Compound Parameter	Final Priority	Priority Scales
1	1	10	11	10	8.8	9	Medium
2	14	15	13	15	9.7	15	Low
3	7	6	2	6	6.7	4	Very High
4	11	4	6	4	8.8	10	Medium
5	5	7	7	7	6.2	2	Very High
6	10	5	10	5	5.5	1	Very High
7	12	12	12	12	7.7	5	High
8	15	11	14	11	9.6	14	Low
9	13	14	15	14	9.0	12	Medium
10	9	2	5	2	6.3	3	Very High
11	8	3	8	3	8.9	11	Medium
12	6	13	9	13	9.4	13	Low
13	3	1	1	1	7.7	6	High
14	4	9	3	9	8.0	8	High
15	2	8	4	8	7.7	7	High